

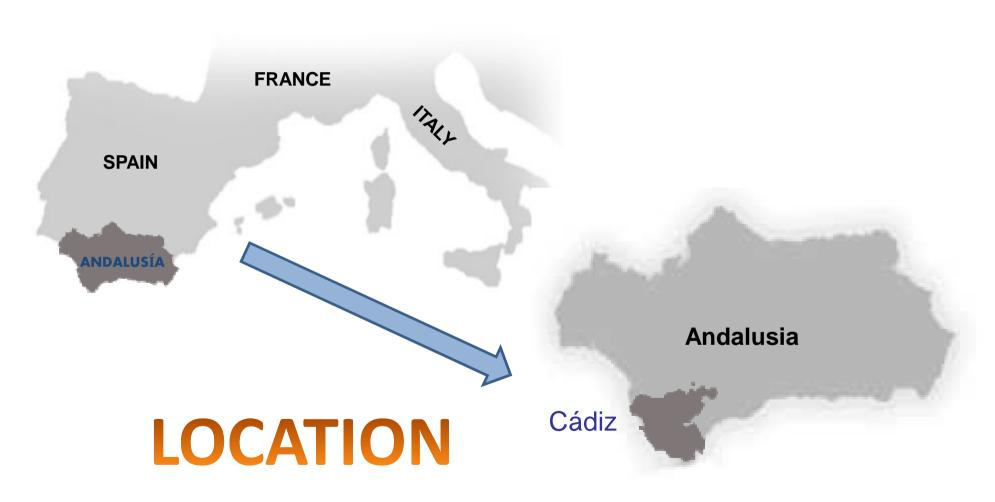
## HOTEL VALENTIN SANCTI PETRI\*\*\*\* & CONVENTION CENTRE COAST OF LIGHT, CADIZ GENERIC INFORMATION PROVINCE OF CÁDIZ







# PROVINCE OF CÁDIZ



## **COMMUNICATIONS**



#### **AIRPORTS**:

- 1. La Parra Airport (Jerez-XRY)
- 2. Gibraltar Airport (GIB)
- 3. San Pablo Airport (Seville-SVQ)
- 4. Pablo Picasso Airport (Málaga-AGP)

## **COMMUNICATIONS**

### Distancias kilométricas entre la provincia de Cádiz y aeropuertos colindantes

Municipios		Aeropuertos								
	Jerez (XRY)	Gibraltar (GB)	Sevilla (SVQ)	Málaga (AGP)						
Cádiz	40 Km.	117 Km.	120 Km.	230 Km.						
Jerez de la Frontera	7 Km.	95 Km.	90 Km.	208 Km.						
Novo Sancti Petri (Chiclana de la Frontera	a) 60 Km.	72 Km.	125 Km.	222 Km.						
Sotogrande (San Roque)	125 Km.	29 Km.	216 Km.	104 Km.						
Costa Ballena (Rota-Chipiona)	40 Km.	160 Km	136 Km.	266 Km.						

Connections with Jerez Airport (XRY): <a href="http://bit.ly/QiLm45">http://bit.ly/QiLm45</a>

Airlines (XRY): <a href="http://bit.ly/WNfurr">http://bit.ly/WNfurr</a>

People with Reduced Mobility: <a href="http://bit.ly/QiMjJR">http://bit.ly/QiMjJR</a>

Connections with Gibraltar Airport (GIB): <a href="http://bit.ly/S4yQ6T">http://bit.ly/S4yQ6T</a>

Algeciras Heliport: <a href="http://bit.ly/WNfdEN">http://bit.ly/WNfdEN</a>

## **COMMUNICATIONS**



Acces by Land (Trains and Buses): http://bit.ly/V5MRWf

Acces by Sea: <a href="http://bit.ly/U5jRcw">http://bit.ly/U5jRcw</a>

Distance Table in Kilometres: <a href="http://bit.ly/V5N7nX">http://bit.ly/V5N7nX</a>

Communications Map: <a href="http://bit.ly/QiNc5g">http://bit.ly/QiNc5g</a>

## THE PROVINCE OF CÁDIZ

44 municipalities.



Tarifa •

Area 7.385 Sq. Kms.

## THE PROVINCE IN FIGURES

**SEA**: - Atlantic and Mediterranean.

- Average Annual Temperatrure: 18°c

- Sea Temperature: 17ºc

#### **SUN:**

- 3.100 hours = 330 days of sunshine/year.

#### **HISTORY:**

- 3.000 years of different cultures and civilizations.
- 27 monuments / sites of historical and artistical interest.
- 68 archeological / historical and folkloric museum.

#### **HERITAGE**

- Birthplace of Flamenco.
- 58 Sherry winecellars of international prestige.
- Pure thoroughbred horses.
- 258 holidays


#### **NATURE:**


- 260 kms. of coastline.
- 76 beaches.
- 6 Natural Parks.


- 7 Natural Reserves.
- 7 Natural countryside sites.
- 4 Natural Monuments.


Altitud (m): 27 Latitud: 36 44 45 Longitud: 6 03 48


La temperatura media por estaciones es de: Primavera: 17°C	Verano: 22°C Otoño: 18°C Invierno: 14°C		La provincia de Cádiz	goza de un clima	templado con 17,6°C	de temperatura	lliedia alluali	Con 3,000 horas	de sol al año, su clima	permite más de 300	días de sol.
N° medio Horas de Sol	181	233	243	297	310	353	337	258	228	187	162
Temp. Media Mínima °C	5.4	7.7	9.4	12.1	15.3	18.0	18.4	16.8	13.3	9.5	7.1
Temp. Media Máxima °C	15.9	20.2	21.5	24.6	28.8	33.0	33.1	30.2	25.0	20.1	16.8
Temp. Media °C	10.7	14.0	15.4	18.4	22.0	25.5	25.7	23.5	19.1	14.7	11.9
MES	ENERO	MARZO	ABRIL	MAYO	JUNIO	JULIO	AGOSTO	SEPTIEMBRE	OCTUBRE	NOVIEMBRE	DICIEMBRE































# MICE EN CÁDIZ GASTRONOMY

**CATERING** 



















































## MICEIN CÁDIZ VENUES


WINECELLARS, CASTLES, FINCAS, COUNTRY HOUSES, MUSEUMS, PALACES, BASTIONS...












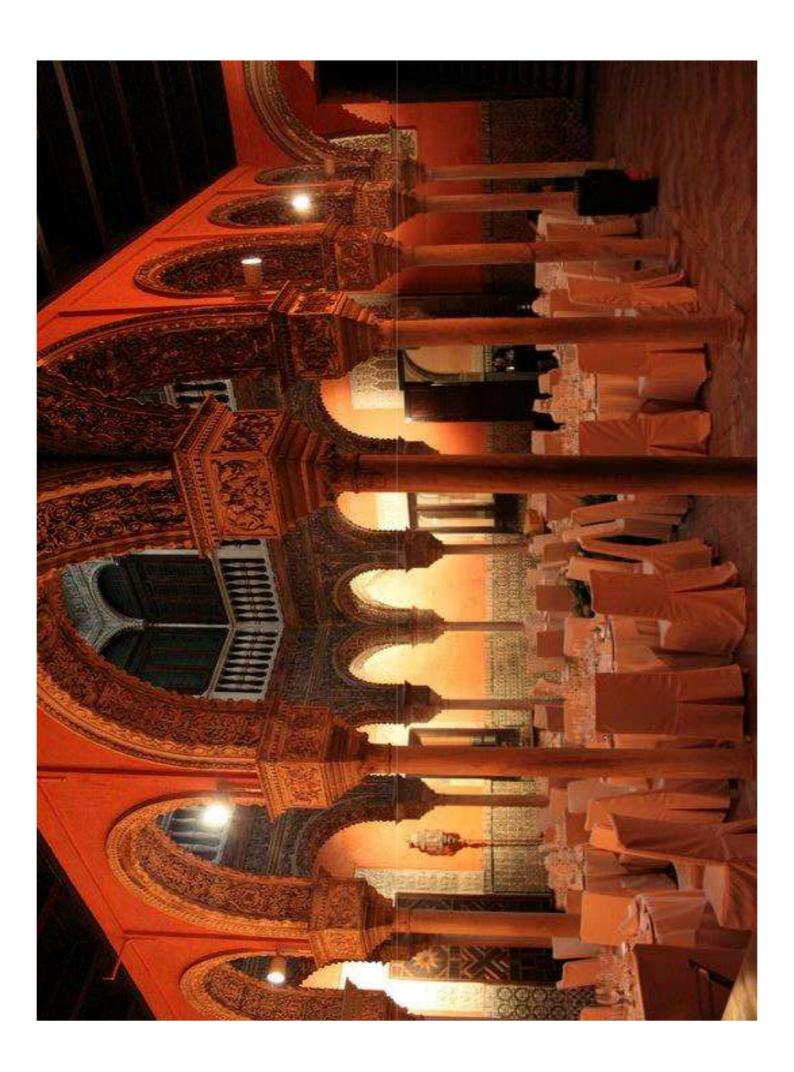





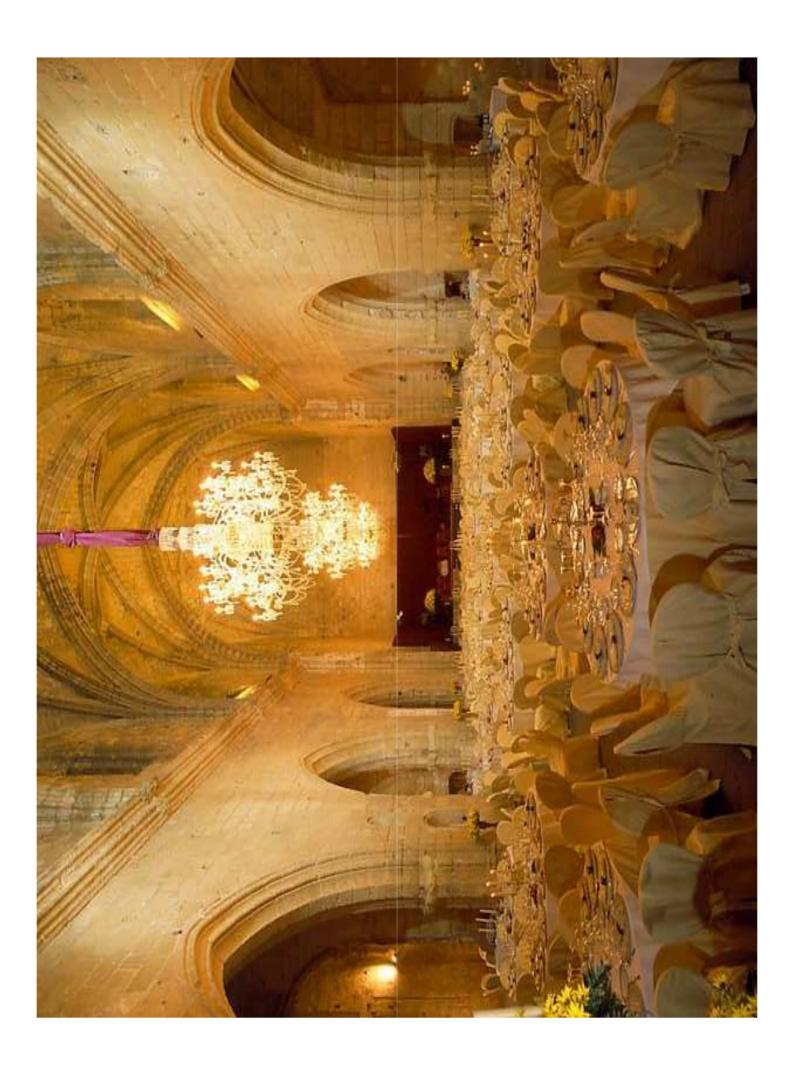























## MICE IN CÁDIZ LEISURE AND BUSINESS

ACTIVITIES, ROUTES, VISITS, FESTIVITIES, TRADITIONS...



